

GEOCHRONOMETRIA 43 (2016): 1–8 DOI 10.1515/geochr-2015-0027

Available online at http://www.degruyter.com/view/j/geochr



ASSESSING THE SENSITIVITY OF RIPARIAN ALGARROBO DULCE (Prosopis flexuosa DC) RADIAL GROWTH TO HYDROLOGICAL CHANGES

SERGIO PIRAINO and FIDEL ALEJANDRO ROIG

Laboratorio de Dendrocronología e Historia Ambiental, IANIGLA, CCT-CONICET-Mendoza, Av. Ruiz Leal s/n, Parque Gral. San Martín, CC 330, PO Box 5500 Mendoza, Argentina.

Received 23 September 2015

Accepted 14 December 2015

Abstract: Ecotones, as for example riparian zones, have long interested ecologists, due to their potential role in generating species biodiversity and evolutionary novelty, as well as their sensitivity to environmental changes. Along riparian areas, vegetation is recognized for its ecological importance in several ecosystemic processes. In the Central Monte Desert (central-west Argentina), Prosopis flexuosa grows in territories characterized by a permanent access to water reservoirs, e.g. along riverbanks, where the species forms the classic gallery forests. Despite the ecosystemic role of the different Prosopis species distributed in arid lands, thus far no analysis has been conducted regarding the relation between their radial growth and hydrological changes, namely streamflow variability, in riparian settings. To fill this gap of knowledge, we performed a dendrochronological analysis considering several riparian P. flexuosa trees differing in their spatial position in relation to the riverbank. Pointer years, correlation function, and regression analyses show differences in the dendrohydrological signal of the studied species, probably function of tree distance from the river. In this sense, radial growth of trees distributed near the riverbank is tightly coupled to spring-summer (September to March) streamflow variability, whereas for farthest trees the ring development is driven by a combination of winter and spring river discharge and late-summer precipitation amount. The presented results demonstrate the potentiality of P. flexuosa, and in a broader sense of the Prosopis genus, in dendrohydrological studies.

Keywords: *Prosopis* genus, riparian forest dynamics, river discharge, semi-arid woodland, tree-ring width.

1. INTRODUCTION

Ecologists, since more than a century, have long been interested in ecotones (Clements, 1905; Odum, 1953). Ecotones, representing transition zones between different adjacent ecological regions, play a fundamental role in generating species biodiversity and evolutionary novelty, thus deserving particular attention in monitoring, man-

Corresponding author: S. Piraino

e-mail: spiraino@mendoza-conicet.gov.ar

agment and conservation programs (Smith et al., 1997; Farina, 2008; Kark, 2013).

Riparian zones, where terrestrial and freshwater ecosystems meet, are a classic example of ecotone (Naiman and Decamps, 1997). These interfaces are among the most diverse and dynamic biophysical habitats on earth, and are particularly sensitive to environmental changes (Naiman and Decamps, 1997).

In riparian areas, vegetation contributes to carbon storage, serves as wildlife habitat and ecological corridor, stabilizes streambank and provides shade, food and organic matter for stream and its biota (Salemi *et al.*, 2012). Riparian forests are therefore recognized for their ecolog-

ISSN 1897-1695 (online), 1733-8387 (print)

^{© 2016} S. Piraino and F.A. Roig. This work is licensed under the Creative Commons Attribution-NonCommercial-NoDerivatives 3.0 License.

ical importance, and the understanding of their growth dynamics and its relation with environmental variability is mandatory in the context of a climatic unstable scenar-io (IPCC, 2007).

Along arid and semi-arid areas worldwide, different species belonging to the *Prosopis* genus (Fabaceae) play a key role in ecosystem structuring (Villagra *et al.*, 2010). This is the case of *P. flexuosa* DC (algarrobo dulce), a facultative phreatophyte tree species dominating the Central Monte Desert woodlands (central-west Argentina). In this region, the species grows in territories characterized by a permanent access to water reservoirs, thus where groundwater is relatively shallow (6–15 m depth), or along riverbanks (Morello, 1958), where the *P. flexuosa* riparian forests contribute to sustain local human development and activities (Goirán *et al.*, 2012).

Dendrochronology is a useful tool in analyzing tree and shrub growth dynamics (Fritts, 1976). Since the ring width represents a proxy record of different abiotic and biotic forcings influencing radial growth, dendrochronological methods have been successfully applied in analyzing the influence of hydrological factors upon riparian species stem growth (e.g. Heuzé *et al.*, 2009; Rodríguez-González *et al.*, 2014).

A number of studies have explored the radial growth dynamics of P. flexuosa woodlands in the Central Monte Desert, analyzing the relation between tree-ring growth and climatic factors as well as the role of environmental heterogeneity upon the ring development (e.g. Giantomasi et al., 2012, 2013; Piraino et al., 2015). Nevertheless, a comprehensive understanding of the species sensitivity to hydrological changes in riparian settings is still lacking (but see Piraino et al., 2015, for a first description of riparian P. flexuosa growth and its relation with precipitation variability). Furthermore, to our knowledge, while several researches examined the relation between hydrology and Prosopis forests stand structure and biomass (see for instance Stromberg et al., 1993), no study has been performed thus far regarding the dendrohydrology of any Prosopis species. To fill this gap of knowledge, we applied dendrochronological techniques to several P. flexuosa trees distributed in a riparian area located in the Central Monte Desert district, differing in their spatial position relative to the riverbank. We hypothesize that i) the species radial growth is mainly determined by hydrological rather than atmospheric climatic factors; ii) growth-hydrological relations are modulated by tree location in the riparian area. Due to the widespread distribution of Prosopis spp. in drylands, with this research we aimed to contribute to the understanding of arid riparian forest growth dynamics, and furthermore stressing the potential utility of the Prosopis genus in dendrohydrological studies.

2. MATERIAL AND METHODS

Sites description

The study area is located in the Central Monte Desert district belonging to the Mendoza Province, central-west Argentina (Fig. 1). Climate is arid to semi-arid, characterized by a mean annual precipitation of 155 mm, and by large seasonal and daily temperature variability (Morello, 1958; Abraham *et al.*, 2009) (Fig. 1).

We selected one site (El Mateo) of *P. flexuosa* forest growing near the Desaguadero river (32°14'31.4"S; 67°41'21.8"W; **Fig. 1**). At the analyzed forest stand, vegetation is composed of *P. flexuosa* with shrub and low arboreal associates such as *Larrea divaricata* Cav., *Geoffroea decorticans* (Hook. & Arn.), *Capparis atamisquea* Kuntze, and *Bulnesia retama* (Hook.) Griseb. Sampled site presents evidence of relatively recent human pressure (stumps), as most of the *P. flexuosa* woodlands distributed in the Central Monte Desert (Villagra *et al.*, 2009).

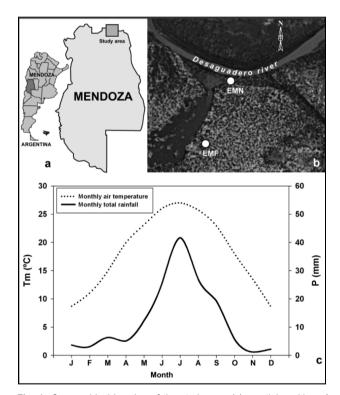


Fig. 1. Geographical location of the study area (a), spatial position of the sampled plots (b), and Ombrothermic diagram drawn according to the methods of Bagnouls and Gaussen (1953) (c). Precipitation and temperature data belongs to the Encón climatic station (32° 15' S, 67° 47' W), covering the 1971–1987 period. Source for the satellite images was Google Earth http://earth.google.es.

During the austral winter of 2011, 2 rectangular plots of 1000 m² (50 × 20 m), differing in hydrological settings (EMN: El Mateo near; EMF: El Mateo far; **Fig. 1**), were established, with the longest plot side parallel to the streambank (**Table 1**). Within the 2 plots, dendrochronological sampling was conducted on all trees regardless of their one- or multi-stemmed form. One to two cores per tree were extracted at about 50 cm above the ground with a gas-powered drill (TED_262R, Tanaka Kogyo Co. Ltd, Chiba, Japan) from a total of 62 trees.

Standard dendrochronological procedures followed Stokes and Smiley (1968): wood samples were glued on wooden supports and polished with progressively finer sandpaper (60–1200 grit), then tree-ring were identified and dated, and widths were measured from pith to bark to the nearest 0.01mm resolution through the facilities of the IPWin4 Image Analysis software (v4.5, Media Cybernetics, USA). The obtained tree-ring series were crossdated and their data quality validated by statistical controls (COFECHA program; Holmes, 1983).

The age-related trend and the influence of exogenous disturbance recorded in raw ring width measurements were removed by standardization procedures through the program ARSTAN40c (Cook and Krusic, 2006). We chose a double de-trending method (Cook, 1985): first, a negative exponential function was fit to each raw treering series, and then we applied a 32-year cubic spline function with 50% cut-off. To reduce the autocorrelation present in ring-width series, autoregressive model of order determined by the Akaike Information Criterion (AIC; Sakamoto et al., 1986) was applied. Tree-ring indices were computed by dividing the measured ring widths by the expected value. Finally, individual standardized series were averaged to produce a mean chronology for each site. We selected the "Residual" version standardized chronology obtained from the ARSTAN40c program, which avoids any possible overestimation of the climate-growth relation (Villalba and Veblen, 1997).

The internal quality of each chronology was examined according to the following statistical indexes: MS (Mean Sensitivity), a measurement of the relative year-to-year change in tree-ring width; EPS (Expressed Population Signal), an estimation of how well a finite-sample chronology can represent the theoretical population chronology based on an infinite number of trees; and RBAR, a measure of the common variance between the single series in a chronology (Fritts, 1976; Wigley *et al.*, 1984). The two latter indexes were calculated for a 15-year win-

Table 1. Geographical and hydrological settings of the sampled plots. EMN — El Mateo near; EMF — El Mateo far. DRB — plot distance from the riverbank. GWD — groundwater depth.

Plot	Altitude (m)	DRB (m)	GWD (m)	Latitude (°S)	Longitude (°W)		
EMN	514	15	2.9	32°14'18.3"	67°41'14.7"		
EMF	513	400	3.6	32°14'30.7"	67°41'21.8"		

dow with a 14-year overlap. EPS, following a previous study performed for *P. flexuosa* woodlands distributed in the Central Monte Desert (Piraino *et al.*, 2015), was considered satisfactory when surpassing a threshold of 0.75 instead of the original 0.85 value proposed by Wigley *et al.* (1984).

Statistical analysis

Environmental-growth relations were calculated through a combination of different dendroecological and statistical methods, considering streamflow and precipitation as the abiotic drivers of the species stem growth.

First, since rapid environmental changes are supposed to cause the formation of extremely narrow or wide treering as response to particularly adverse or favorable conditions, raw annual growth series were examined through pointer year analysis (Schweingruber et al., 1990). Pointer years were calculated following the "normalization in a moving window" method, by selecting a 5-years-long window (Cropper, 1979). A given year was considered as a pointer one when at least 67% of the analyzed trees exhibited a change in the radial growth greater than 50%. Calculations were performed through the WEISER software (Gonzalez, 2001). Once established, pointer years were compared to annual streamflow and rainfall averages, respectively defined according to hydrological and biological criteria. Mean annual streamflow, coincident with previous year July-current year June period, was computed following Vich et al. (2014). On the other hand, annual precipitation average corresponded to previous year April-current year March period, representing the time window between the end of preceding and current growing seasons (Giantomasi et al., 2012).

Then, to assess the most important hydrological factors influencing radial growth, correlation functions (Blasing et al., 1984) were performed matching residual ring growth against monthly streamflow and precipitation amount. In order to directly compare the influence of both hydrological variables upon the ring development, we focused on the common time period from preceding year April to current year March, when cambium activity ends (Giantomasi et al., 2012). Correlations were computed with the software DENDROCLIM2002 and tests for significance were determined through the bootstrap method (Guiot, 1991; Biondi and Waikul, 2004). Possible differences in radial growth-environmental variability relation as function of tree spatial distribution were analyzed by the means of ANOVA computed on the r/s coefficients (r being the Pearson correlation moment, and s its standard deviation), focusing only on the current growing season period (October to March; Giantomasi et al., 2012).

Finally, regression analyses were computed to model the relation between radial growth and environmental variables. For model selection, we considered an information-theoretic approach, using Akaike Information Criterion corrected for small samples (AICc; Burnham and Anderson, 2002) to compare a suite of competing models. The best model was selected using the lowest AICc value from a set of candidates. AICc was calculated through the "AICcmodavg" package present in the R software (R Core Development Team 2011; Mazerolle and Mazerolle, 2015).

In all the abovementioned analyses, calculations were performed for the common time period 1991-2008 (n = 18), selected due to the short extension of streamflow data (available for 1991-2012), and to the last year (2008; data not shown) of both EMN and EMF tree-ring chronologies showing an EPS value higher than the 0.75 threshold established in this research. Although precipitation data covers a larger period (1950-2011), through the established common time window we obtained a clearer picture of the dendrohydrological potential of the studied species. Streamflow data, belonging to the Encón gauge station (32°13'30.10" S; 67°48'24.00" W), located at approximately 12 Km from the analyzed forest stand, were downloaded from the webpage of the "Subsecretatia de Recursos Hídricos" (available at http://www.hidricosargentina.gov.ar/acceso bd.php). Precipitation values were obtained from the San Juan Airport gauge station (31° 34' S; 68° 25' W), placed at 100 Km from the study area and which have been successfully used in a previous dendroclimatological analysis of P. flexuosa (Piraino et al., 2015).

3. RESULTS

Characteristics of the tree-ring chronologies

As reported in previous researches performed in the Central Monte Desert, the *P. flexuosa* wood is particularly heavy and hard, and difficult to cut (Villalba, 1985; Iglesias, 2010). Annual rings are semi-ring-porous and present small to large-sized vessels with simple perforation plates (Villalba, 1985). Tree-ring structure is more evident in the radial section close to the pith, since closer to the bark rings become thinner and more difficult to recognize (Giantomasi *et al.*, 2009). Nevertheless, the transition from early- to late-wood, characterized by a decrease in average pore diameter, along with the presence of abundant axial parenchyma, allowed a reliable determination of the annual species radial growth (**Fig. 2**).

38 samples from 32 trees contributed to the construction of the two tree-ring chronologies, spanning from 47 to 51 years (**Table 2**). During the chronologies development, two trees belonging to the EMF plot were excluded, in order to obtain radial growth data from individuals of similar age and therefore reduce the 'noise' caused by the variation of other factors than spatial position in the riparian zone. Mean annual growth rate, mean correlation (MC), mean sensitivity (MS), as well as mean EPS and RBAR values present similar results among the developed chronologies, being slightly higher for the EMN plot (**Table 2**).

Streamflow and precipitation influences on tree radial growth

Pointer years analysis detected respectively three (years 1996, 2000 and 2007) and two (1996 and 2002) characteristics narrow tree-rings for the EMN and the EMF chronologies (**Fig. 3**). During 1996, at both EMN and EMF plots the totality of individual chronologies showed extremely narrow rings. Regarding the two remaining pointer years emerged at the EMN, 69% (2000) and 73% (2007) of the sampled trees experienced a strong decrease in their radial growth, while at the EMF plot, pointer year during 2002 where registered by 69% of the sampled individuals.

Narrow rings emerged for both the EMN and the EMF chronologies during 1996 corresponded to a year of zero-streamflow value. Concerning the EMN plot, annual streamflow values during the two remaining pointer years were lower than mean (years 2000 and 2007, respectively 34% and 89% of annual streamflow average), while annual precipitation was higher than historical mean (respectively 112% and 199%). Finally, the negative pointer

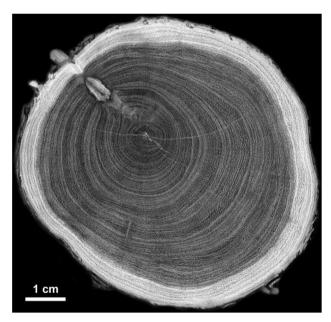


Fig. 2. Prosopis flexuosa cross-section showing annual rings.

Table 2. Characteristics of the tree-ring chronologies. N — Number of sampled trees per plot (in parenthesis: total number of dendrochronological samples); Period — time range of the sampled cores; TRW — mean ring-width value; MC — mean correlation between series at each plot; MS — mean sensitivity; EPS — mean Expressed Population Signal, RBAR — average correlation between all series.

Plot	N	Period	TRW (mm)	МС	MS	EPS	RBAR
EMN	19(21)	1964-2010	1.56	0.518	0.470	0.74	0.16
EMF	13(17)	1960-2010	1.52	0.505	0.419	0.58	0.12

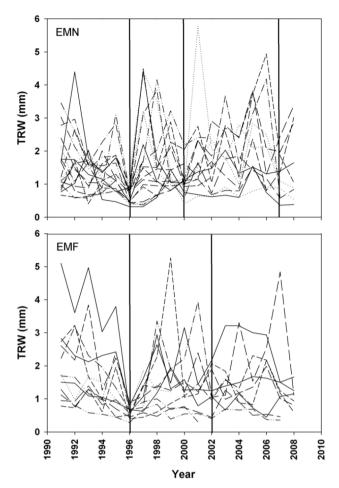


Fig. 3. Raw ring-width series of the analyzed trees showing pointer years (vertical lines) at the EMN and EMF plots for the common period 1991–2008.

year emerged during 2002 for the EMF chronology corresponded to a year characterized by lower than mean annual precipitation (94%) and higher than mean annual streamflow amounts (304%).

Correlation function analysis performed between standardized chronologies and monthly environmental data revealed different dendrohydrological signals among the selected *P. flexuosa* populations. EMN radial growth is favored by above-mean spring-summer streamflow values (September to March), while abundant precipitation during May negatively influenced the ring development (**Fig. 4**). Regarding the EMF chronology, ring growth is positively associated to high streamflow values during autumn and winter months (**Fig. 4**). Furthermore, at this plot radial growth is benefited by higher than mean streamflow values during spring period (September-October) and by late-summer (March) abundant precipitation (**Fig. 4**).

Variability in the hydrological settings among the analyzed plots modulated the dendrohydrological signals regarding streamflow influence on the ring growth (one-way ANOVA, F = 17.08; p = 0.0002; data not shown), while no significant differences emerged concerning the precipitation-radial growth relation (one-way ANOVA, F = 4.68; p = 0.0557; data not shown).

Model selection using different combination of dependent and explanatory variables showed that the set of models for residual growth values depending on streamflow and precipitation were stronger than the null model (no predictors; data not shown). EMN ring growth is best explained by a quadratic regression with mean streamflow values of spring-summer months (September, December, January, February and March) as explanatory

Fig. 4. Correlation functions between each EMN and EMF residual chronologies and monthly total streamflow and precipitation data for the common period 1991–2008. Black bars indicate significance at p < 0.05.

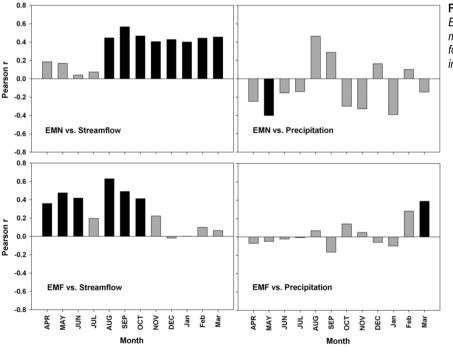


Table 3. Model parameters (explanatory variables), significance (p), slope and adjusted coefficient of determination (R^2 adj.) for the "optimal model" of each dependent variable. StrFI — Streamflow; P — Precipitation. SDJFM referred to the mean streamflow values of September, December, January, February and March months.

Plot	Constant	Parameter	р	Slope	Parameter	Slope	р	R²adj.
EMN	0.9867	StrFI(SDJFM)	0.0222	>0	StrFI(SDJFM) ²	<0	0.0464	0.3516
EMF	0.791567	StrFI(August)	0.00731	>0	P(March)	>0	0.06887	0.416

variable (**Table 3**). On the other hand, the EMF radial growth is best explained by a linear model with August streamflow and March precipitation as explanatory variables (being the last variable marginally statistical significant at the p < 0.05 level; **Table 3**).

4. DISCUSSION

At the two examined plots, raw tree-ring statistics (namely MC, MS, EPS and RBAR) showed slightly higher values for the EMN (nearest trees) than the EMF (farthest trees) chronology. This can be consequence of possible differences in hydrological settings among the *P. flexuosa* stands. In these sense, the results emerged in a previous research (Piraino *et al.*, 2015) suggest that the proximity to a source of stable water supply, as for example an active stream, can influence the common ring growth signal, due to the minimization of the individualistic response to water-table fluctuations in a facultative phreatophytic species as *P. flexuosa* (Morello, 1958; Cook, 1987; Jobbágy *et al.*, 2011).

Pointer years seemed to be mainly associated to streamflow rather than precipitation changes, although some differences emerged among the selected plots. Indeed, while the presence of narrow rings at both chronologies, experienced by 100% of the analyzed trees during 1996, corresponded to a year of zero-streamflow values, the remaining negative pointer years seemed to reflect a strongest dependence of nearest trees radial growth to streamflow extremes, while for farthest trees apparently the combination of both hydrological resources drove the occurrence of narrow ring widths.

Correlation function analysis results showed differences in the dendrohydrological signal among the sampled stands. At the EMN plot, radial growth is enhanced by above-average spring-summer streamflow values, and no statistically significant result emerged regarding growing season precipitation influence on the stem growth. On the other hand, at the EMF the ring development is positively related to winter and spring river discharge and late-summer precipitation amount.

From a physiological point of view, these results are understandable considering the different phases of the species cambium activity, and possible diverse strategies in sub-surface (streamflow) and meteoric (precipitation) water use, the latter probably reflecting the spatial distribution of the examined trees (Naiman and Decamps, 1997). In the Central Monte Desert, the *P. flexuosa* treering development takes place from October to March (Giantomasi et al., 2012). Thus, at the EMN plot, radial growth seemed to be tightly coupled to streamflow changes along the whole growing season. On the other hand, at the EMF plot, winter streamflow variability probably contributed to the recharge of water-table, thus favoring tree growth in the following growing season. Furthermore, for far trees, the activation of cambium possibly relied on above-average streamflow during the month of October, while the presence of a second pulse of radial growth, which takes place during February-March as evidenced by Giantomasi et al. (2012), is likely function of late-summer rainfall amount. In this sense, farthest trees are apparently more flexible in using different water sources than nearest trees, in agreement with an isotopic analysis performed for other riparian Prosopis species (P. vellutina) distributed in semi-arid regions of USA (Snyder and Williams, 2000).

The regression analysis further contributed to understand how the examined riparian P. flexuosa stand responds to streamflow changes, particularly for trees distributed near the riverbank. The quadratic model emerged for the EMN radial growth suggested that although a positive relation among the ring development and springsummer streamflow exists (as found in correlation function analysis), an excessively abundant river discharge (e.g. flooding) can be detrimental for the species stem growth. This result evidenced that the EMN P. flexuosa radial growth can be inhibited by stress under conditions that are too wet or too dry. Thus, following the subsidystress theory, high river discharge can have both a positive and a negative effect upon tree growth, due to high water and nutrient availability (subsidy), or through longterm soil saturation and root anoxia (stress) (Odum et al., 1979; Rodríguez-González et al., 2010). This result is sound with studies analyzing the response of riparian temperate species such as Hedera helix L. and Taxodium distichum (L.) Rich. to hydrological changes (Heuzé et al., 2009; Palta et al., 2012).

Several works highlighted a heterogeneous response of riparian species radial growth to hydrological factors as function of hydrological settings variability (e.g. distance from the river bank, elevation, groundwater depth). Tardif and Bergeron (1993) analyzed the relation of *Fraxinus nigra* Marshall radial growth in a Canadian boreal floodplain with climatic and hydrological fluctuations. Trees distributed in sites exposed to flooding responded much more to the negative impact of spring precipitation, while differences in elevation influenced the species growth response to summer precipitation. Rodríguez-González et al. (2014) demonstrated that the sensitivity to hydrological changes of Alnus glutinosa (L.) Gaertn. in the eastern Iberian peninsula is function of differences in elevation and distance from the riverbank. Helama et al. (2013) examined the dendroclimatic signals of riparian and upland pines forest interior in Finland, and showed that the former reacted negatively to increased rainfall in June, whereas the latter showed a positive response to the same climatic forcing. Dudek *et al.* (1998) founded that differences in elevation modulate the response of Populus deltoids W. Bartram ex Humphry Marshall and Juglans nigra L. to streamflow and climate. Regarding arid riparian forests, the strength in the flowgrowth relationship of riparian Populus trichocarpa (Torr. & Gray) stands distributed in Sierra Nevada (USA) varied with tree position in the floodplain (Stromberg and Patten, 1996), while the eastern white pine (Pinus strobus L.) growth response to environmental variability is modulated by differences in hydrological settings among floodway and terrace sites (Chhin et al., 2013).

5. CONCLUSIONS

In this research, we explored for the first time the role of streamflow as a potential influencing factor on the radial growth variability of riparian Prosopis woodland. The presented results evidenced a strong dependence of the P. flexuosa radial growth to streamflow changes, although some differences in the dendrohydrological signal as function of tree spatial distribution emerged. This information is particularly relevant considering the projected decrease in winter precipitation amount for the studied area (Boulanger et al., 2006), which will probably be detrimental for the forest growth dynamics. Finally, the relative high agreement between year-to-year growth variability and river discharge values suggested that P. flexuosa (and potentially other species belonging to the Prosopis genus) is a good candidate in dendrohydrological studies.

ACKNOWLEDGMENTS

The first author acknowledges CONICET for PhD and Post-Doctoral fellowships. The authors warmly thank the Aguero family and the Dirección de Recursos Naturales Renovables of the Mendoza Province for allowing sampling. Special thanks are due to Hugo Debandi (IADIZA-CCT Mendoza) for his invaluable help during fieldwork and to Rafael Bottero (IANIGLA-CCT Mendoza) for his drawing assistance. We acknowledge the two anonymous reviewers for their detailed revisions and constructive comments that greatly improved our manuscript.

REFERENCES

- Abraham E, del Valle HF, Roig F, Torres L, Ares JO, Coronato F, Godagnone R, 2009. Overview of the geography of the Monte Desert biome (Argentina). *Journal of Arid Environments* 73(2): 144– 153, DOI 10.1016/j.jaridenv.2008.09.028.
- Bagnouls F and Gaussen H, 1953. Saison sèche et indice xérothermique (Dry season and xerothermic index). Bulletin de la Société d'histoire naturelle de Toulouse 88: 193–240.
- Biondi F and Waikul K, 2004. DENDROCLIM2002: A C++ program for statistical calibration of climate signals in tree-ring chronologies. *Computers & Geosciences* 30(3): 303–311, DOI 10.1016/j.cageo.2003.11.004.
- Blasing TJ, Solomon AM and Duvick DN, 1984. Response functions revisited. *Tree-Ring Bulletin* 44: 1–15.
- Boulanger JP, Martinez F and Segura EC, 2006. Projection of future climate change conditions using IPCC simulations, neural networks and Bayesian statistics. Part 1: Temperature mean state and seasonal cycle in South America. *Climate Dynamics* 27(2–3): 233– 259, DOI 10.1007/s00382-006-0134-8.
- Burnham KP and Anderson DR, 2002. Model selection and multimodel inference: a practical information-theoretic approach. Springer Science & Business Media.
- Chhin S, Chumack K, Dahl T, David ET, Kurzeja P, Magruder M and Telewski FW, 2013. Growth-climate relationships of *Pinus strobus* in the floodway versus terrace forest along the banks of the Red Cedar River, Michigan. *Tree-Ring Research* 69(2): 37–47, DOI 10.3959/1536-1098-69.2.37.
- Clements FE, 1905. Research methods in ecology. University Publishing Company.
- Cook ER, 1985. A time series analysis approach to tree ring standardization. PhD Thesis, Lamont-Doherty Geological Observatory, New York.
- Cook ER, 1987. The decomposition of tree-ring series for environmental studies. *Tree-Ring Bulletin* 47: 37–59.
- Cook ER and Krusic PJ, 2006. ARSTAN 41: a tree-ring standardization program based on detrending and autoregressive time series modeling, with interactive graphics. Tree-Ring Laboratory, Lamont Doherty Earth Observatory of Columbia University, New York.
- Cropper JP, 1979. Tree-ring skeleton plotting by computer. *Tree-Ring* Bulletin 39:47–59.
- Dudek DM, McClenahen JR and Mitsch WJ, 1998. Tree growth responses of *Populus deltoides* and *Juglans nigra* to streamflow and climate in a bottomland hardwood forest in central Ohio. *The American midland naturalist* 140(2): 233–244.
- Farina A, 2008. Principles and methods in landscape ecology: towards a science of the landscape (Vol. 3). Springer Science & Business Media.
- Goirán SB, Aranibar JN, and Gomez ML, 2012. Heterogeneous spatial distribution of traditional livestock settlements and their effects on vegetation cover in arid groundwater coupled ecosystems in the Monte desert (Argentina). *Journal of Arid Environments* 87: 188– 197, DOI 10.1016/j.jaridenv.2012.07.011
- Kark S, 2013. Ecotones and ecological gradients. In *Ecological Systems* (pp. 147–160). Springer New York.
- Fritts HC, 1976. Tree Rings and Climate. Academic Press, London.
- Giantomasi MA, Roig Juñent FA, Villagra PE and Srur AM, 2009. Annual variation and influence of climate on the ring width and wood hydrosystem of *Prosopis flexuosa* DC trees using image analysis. *Trees* 23: 117–126, DOI 10.1007/s00468-008-0260-5.
- Giantomasi MA, Roig-Juñent F, Patón-Domínguez D and Massaccesi G, 2012. Environmental modulation of the seasonal cambial activity in *Prosopis flexuosa* DC trees from the Monte woodlands of Argentina. *Journal of Arid Environments* 76: 17–22, DOI 10.1016/j.jaridenv.2011.08.010.
- Giantomasi MA, Roig-Juñent FA and Villagra PE, 2013. Use of differential water sources by *Prosopis flexuosa* DC: a dendroecological study. *Plant Ecology* 214(1): 11–27, DOI 10.1007/s11258-012-0141-2.

- Gonzalez IG, 2001. Weiser: a computer program to identify event and pointer years in dendrochronological series. *Dendrochronologia* 19(2): 239–244.
- Guiot J, 1991. The bootstrapped response function. *Tree-Ring Bulletin* 51: 39–41.
- Helama S, Arentoft BW, Collin-Haubensak O, Hyslop MD, Brandstrup CK, Mäkelä HM, Tian Q and Wilson R, 2013. Dendroclimatic signals deduced from riparian versus upland forest interior pines in North Karelia, Finland. *Ecological Research* 28(6): 1019–1028, DOI 10.1007/s11284-013-1084-3.
- Heuzé P, Dupouey JL and Schnitzler A, 2009. Radial growth response of *Hedera helix* to hydrological changes and climatic variability in the Rhine floodplain. *River Research and Applications* 25(4): 393– 404, DOI 10.1002/rra.1165.
- Holmes RL, 1983. Computer-assisted quality control in tree-ring dating and measurement. *Tree-Ring Bulletin* 43: 69–78.
- Iglesias MR, 2010. Evaluación de la vegetación leñosa como depósito de carbono en un gradiente Árido—Semiárido Argentino (Evaluation of woody vegetation as carbon sink in an Argentinean Arid-Semiarid gradient). Doctoral dissertation, Universidad Nacional de Córdoba, Argentina (in Spanish).
- IPCC WG I, 2007. Climate Change 2007: The Physical Science Basis. Contribution of Working Group. In: Solomon S, Qin D, Manning M, Chen Z, Marquis M, Averyt KB, Tignor M and Miller HL, eds, Fourth Assessment Report of the Intergovernmental Panel on Climate Change. Cambridge University Press, Cambridge.
- Jobbágy EG, Nosetto MD, Villagra PE and Jackson RB, 2011. Water subsidies from mountains to deserts: their role in sustaining groundwater-fed oases in a sandy landscape. *Ecological Applications* 21(3): 678–694, DOI 10.1890/09-1427.1.
- Mazerolle MJ and Mazerolle MMJ, 2015. Package 'AICcmodavg'.
- Morello J, 1958. La *Provincia Fitogeográfica del Monte (The Monte Phytogeographical Province)*. Tucumán: Opera Lilloana II, 155pp (in Spanish).
- Naiman RJ and Décamps H, 1997. The ecology of interfaces: riparian zones. Annual Review of Ecology and Systematics 28: 621–658, DOI 10.1146/annurev.ecolsys.28.1.621.
- Odum EP, 1953. *Fundamentals of ecology*. W.B. Saunders, Philadelphia. Odum EP, Finn JT and Franz EH, 1979. Perturbation theory and the
- subsidy-stress gradient. *BioScience* 29(6): 349–352.
- Palta MM, Doyle TW, Jackson CR, Meyer JL and Sharitz RR, 2012. Changes in diameter growth of *Taxodium distichum* in response to flow alterations in the Savannah River. *Wetlands* 32(1): 59–71, DOI 10.1007/s13157-011-0245-9.
- Piraino S, Abraham EM, Diblasi A and Roig-Juñent FA, 2015. Geomorphological-related heterogeneity as reflected in tree growth and its relationships with climate of Monte Desert *Prosopis flexu*osa DC woodlands. *Trees* 29(3): 903–916, DOI 10.1007/s00468-015-1173-8.
- R Development Core Team, 2011. R: A language and environment for statistical computing. R Foundation for Statistical Computing, Vienna, Austria. ISBN 3-900051-07-0, URL http://www.Rproject.org/.
- Rodríguez-González PM, Stella JC, Campelo F, Ferreira MT and Albuquerque A, 2010. Subsidy or stress? Tree structure and growth in wetland forests along a hydrological gradient in Southern Europe. *Forest Ecology and Management* 259(10): 2015–2025, DOI 10.1016/j.foreco.2010.02.012.
- Rodríguez-González PM, Campelo F, Albuquerque A, Rivaes R, Ferreira T and Pereira JS, 2014. Sensitivity of black alder (*Alnus*

glutinosa [L.] Gaertn.) growth to hydrological changes in wetland forests at the rear edge of the species distribution. *Plant Ecology* 215(2): 233–245, DOI 10.1007/s11258-013-0292-9.

- Sakamoto Y, Ishiguro M and Kitagawa G, 1986. *Akaike information criterion statistics*. Dordrecht, The Netherlands: D. Reidel.
- Salemi LF, Groppo JD, Trevisan R, de Moraes JM, de Paula Lima W and Martinelli LA, 2012. Riparian vegetation and water yield: A synthesis. *Journal of Hydrology* 454–455: 195–202, DOI 10.1016/j.jhydrol.2012.05.061.
- Schweingruber FH, Eckstein D, Serre-Bachet F and Bräker OU, 1990. Identification, presentation and interpretation of event years and pointer years in dendrochronology. *Dendrochronologia* 8: 9–38.
- Smith TB, Wayne RK, Girman DJ and Bruford MW, 1997. A role for ecotones in generating rainforest biodiversity. *Science* 276(5320): 1855–1857, DOI 10.1126/science.276.5320.1855.
- Snyder KA and Williams DG, 2000. Water sources used by riparian trees varies among stream types on the San Pedro River, Arizona. *Agricultural and Forest Meteorology* 105(1): 227–240, DOI 10.1016/S0168-1923(00)00193-3.
- Stokes MA and Smiley TL, 1968. An introduction to tree-ring dating. University of Arizona Press.
- Stromberg JC, Wilkins SD and Tress JA, 1993. Vegetation-hydrology models: implications for management of *Prosopis velutina* (velvet mesquite) riparian ecosystems. *Ecological Applications* 3(2): 307– 314, DOI 10.2307/1941833.
- Stromberg JC and Patten DT, 1996. Instream flow and cottonwood growth in the eastern Sierra Nevada of California, USA. *Regulated Rivers: Research & Management* 12(1): 1–12.
- Tardif J and Bergeron Y, 1993. Radial growth of *Fraxinus nigra* in a Canadian boreal floodplain in response to climatic and hydrological fluctuations. *Journal of Vegetation Science* 4(6): 751–758, DOI 10.2307/3235611.
- Vich AIJ, Norte FA and Lauro C, 2014. Análisis regional de frecuencias de caudales de ríos pertenecientes a cuencas con nacientes en la cordillera de Los Andes (Regional flow frequency analysis of river basin with headwaters at the Andes cordillera). *Meteorologica* 39(1): 3–26 (in Spanish).
- Villagra PE, Defossé GE, Del Valle HF, Tabeni S, Rostagno M, Cesca E and Abraham E, 2009. Land use and disturbance effects on the dynamics of natural ecosystems of the Monte Desert: Implications for their management. *Journal of Arid Environments* 73(2): 202– 211, DOI 10.1016/j.jaridenv.2008.08.002.
- Villagra PE, Vilela A, Giordano C and Alvarez JA, 2010. Ecophisiology of Prosopis species from the arid land of Argentina: What do we know about adaptation to stressful environments? In: Ramawat K.G. (Ed.), Desert Plant, Biology and Biotechnology. Springer-Verlag, Berlin, Heidelberg.
- Villalba R, 1985. Xylem structure and cambial activity in *Prosopis flexuosa* DC. *IAWA Bulletin* 6: 119–130, DOI 10.1163/22941932-90000923.
- Villalba R and Veblen TT, 1997. Spatial and temporal variation in Austrocedrus growth along the forest-steppe ecotone in northern Patagonia. Canadian Journal of Forest Research 27: 580–597, DOI 10.1139/x96-209.
- Wigley TML, Briffa KR and Jones PD, 1984. On the average value of correlated time series, with applications in dendroclimatology and hydrometeorology. *Journal of Climate and Applied Meteorology* 23(2): 201–213, DOI 10.1175/1520-0450(1984)023<0201:OTAVOC>2.0.CO;2.